
Yolo County

The Yolo County Courthouse in Woodland. (2002) Part 2 of 2 parts: West Sacramento, Yolo Bypass, UC Davis, Davis, Winters, Clarksburg









The new State Teachers Retirement System building in West Sacramento. (2010)












The entrance to the Port of Sacramento. (February 2009)



West Capitol Ave. was the old entrance to Sacramento. Motels lined the street. The most famous was the El Rancho. It is now a Buddhist templs. (February 2009)







The Delta Queen. This boat plied the Sacramento River travelling to San Francisco. The boat was built in Stockton in 1928. (June 2002)


1日11

卖

10.25


1














(April 2006)

The red on the water is an aquatic fern that turns red in cold weather. It floats with a single root dipping into the water. (April 2006)




(April 2006)







(April 2006)















University of California at Davis














University of California at Davis






University of California at Davis


Aside from being a great university noted for its agricultural research there are three features that standout-the Mondavi Center which has become a regional performing arts center, the Botanical Garden which stretches along Putah Creek and the campus art work some of it done by the sculptor Robert Arneson.














University of California at Davis





Davis





Winters




Winters is a farm town west of Davis. It is most famous for its restaurants-the Buckthorn and Putah Creek. (September 2002)











Clarksburg









Saramento Deep Water Channel

The channel that carries ships from San Francisco Bay to the Port of Sacramento. Mostly rice is shipped from this port. (2010)

