Tuolumne County The Tuolumne County Courthouse in Sonora. Part 2 of 2: Priest Grade, Groveland, Olmsted Point, Tioga Pass.



Tuolumne County

© 2012 by Larry Stevens stevens.lawrence@comcast.net





Priest Grade


This is one of the steeper ascents over the Sierra. Highway 120 rises 910 feet over six miles. The old Priest Grade Road is steeper rising the same height over 2.7 miles. (September 2007)















Big Oak Flat (September 2007)



Groveland

Groveland and Big Oak Flat are both communities that date back to Gold Rush Days. Now they thrive on the traffic to Yosemite Park. (September 2007)


































Lake Tenaya (September 2007)






Tioga Pass (September 2007)




Tioga Pass (September 2007)




Tioga Pass



Yosemite Park East Entrance



Lake Tenaya (June 2010)




Lake Tenaya (June 2010)





Tioga Pass (June 2010)






Half Dome as seen from Olmsted Viewpoint



Tuolumne Canyon







Sonora Pass

(May 2002)

