San Diego County

The San Diego County Courthouse in San Diego. Part 6 of 6: Border communities.



San Diego County

© 2012 by Larry Stevens stevens.lawrence@comcast.net





Tijuana River










Tijuana River

Parts of the border are so rugged that they are patrolled on horseback. (February 2008)








Dulzura

Dulzura is located on Highway 94 about ten miles from the Mexican border. It has a population of about 700. (February 2008)








































Campo

Campo is a former Army camp where the famous Buffalo soldiers were stationed. This was an all-black cavalry unit dating back to the Indian Wars. Now it is the headquarters of the Border Patrol. There are three museums here. (February 2008)



Campo



Campo (February 2008)



Campo (February 2008)



Campo (February 2008)





Campo



Campo







Campo Indian Reservation



Campo Indian Reservation


The headquarters of the tribe. There are 351 members who live here. The reservation which covers 15,000 acres was established in 1893. (February 2008)












Potrero












Oak Knolls (February 2008)



Oak Knolls (February 2008)



Jamul is just outside San Diego on Highway 94 to Tecate. The population if 6,163. (February 2008)















Jacumba

Jacumba is located on old Highway 80. During the 1930's it was a resort featuring hot springs. Today it has a population of 561. (February 2008)





























Boulevard has a population of 315. It is located on Highway 80. (February 2008).



Boulevard (February 2008)



Boulevard (February 2008)

