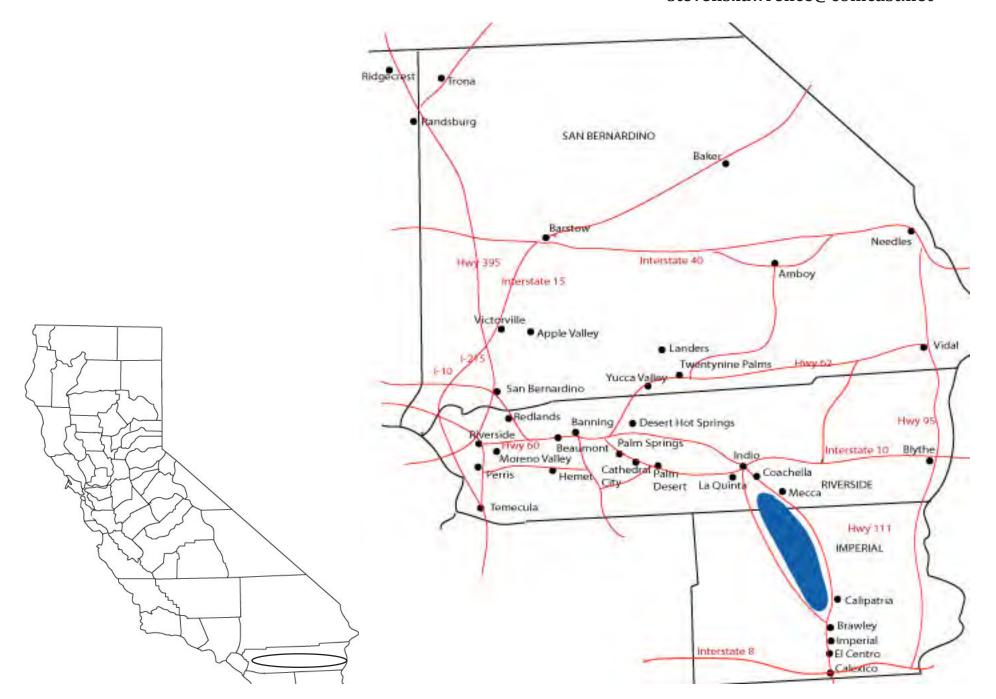
Riverside County

The old County Courthouse in Riverside. Part 5 of 9: Highway 74, Idyllwild.



Riverside County

© 2012 by Larry Stevens stevens.lawrence@comcast.net




Highway 74




















Idyllwild

Idyllwild is a resort community about 5,000 feet up on the side of San Jacinto Mountain, It has a population of about 4,000. (April 2009)






















On this warm spring day there was still snow on the ground. (April 2009)



































































The casino of the Morongo Band of Native Americans. (April 2009)





Desert Hot Springs

The city was established by L.W. Coffee in 1941. It now has a population of 26,000. It has several resorts that feature hot baths. (April 2009)




Cabot Yerxa was the first settler here in 1913. He built the Cabot Adobe which is now a museum and the oldest adobe structure in Riverside County. (April 2009)











Desert Hot Springs

Mt. San Jacinto is about 11,000 feet tall. This is the view from the valley. You can see there is still snow on the mountain. (April 2009)

