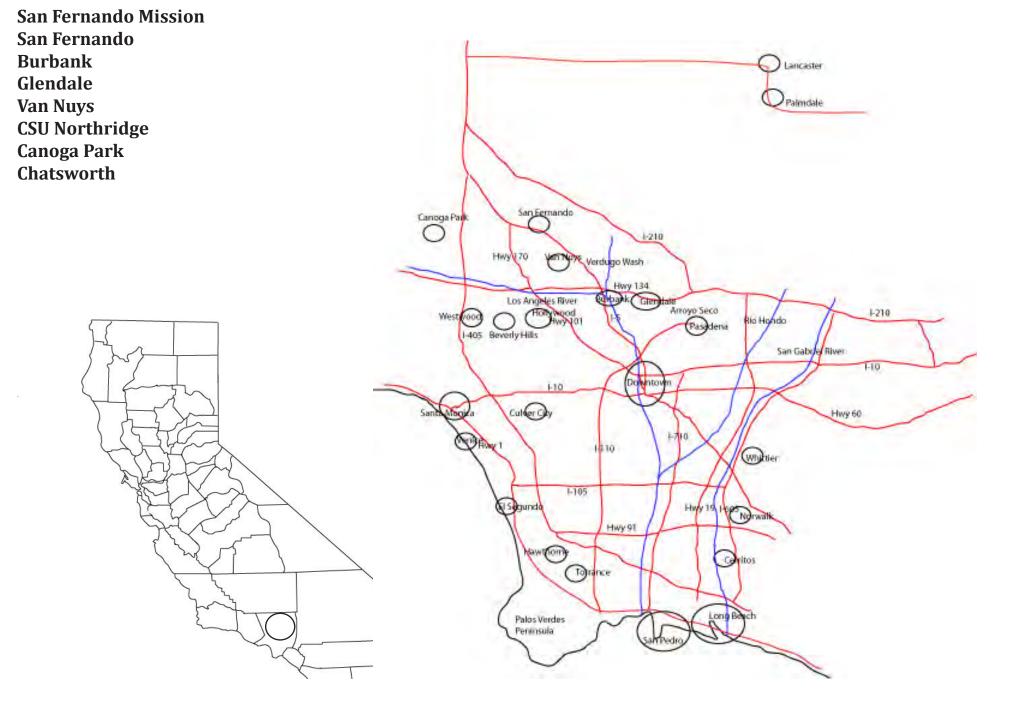
Los Angeles County Courthouse downtown. Part 24 of 25: San Fernando, Burbank, Glendale, Van Nuys.



Los Angeles County

© 2012 by Larry Stevens stevens.lawrence@comcast.net
























San Fernando (June 2002)


















Burbank is a media center with movie and TV studios located here. (June 2004)
























The city hall is a good example of art deco civic architecture. The city has a population 192,000 which makes it the 22nd largest in the state. It became a city in 1906 and is one of the five cities in the San Fernando Valley.

















Van Nuys

Van Nuys is the government center for the Valley. (June 2004)



Van Nuys

The Valley covers 260 square miles. Most of it – about 224 miles – is within the Los Angeles city boundaries. The only cities in the Valley are San Fernando, Burbank, Glendale, Calabasas and Hidden Hills.



Van Nuys



(June 2004)

Cal State Northridge is in the middle of the Valley. The school was established in 1958. It has 36,000 students. (June 2004)









A remnant of the Northridge Earthquake of 1994. (June 2004)









Reseda





Sherman Oaks







Sherman Blvd. runs down the middle of the San Fernando Valley. (June 2004)



Chatsworth

Much of the Valley's boulevards are tacky – strip malls and fast food restaurants. (June 2004)



Chatsworth



(June 2004)