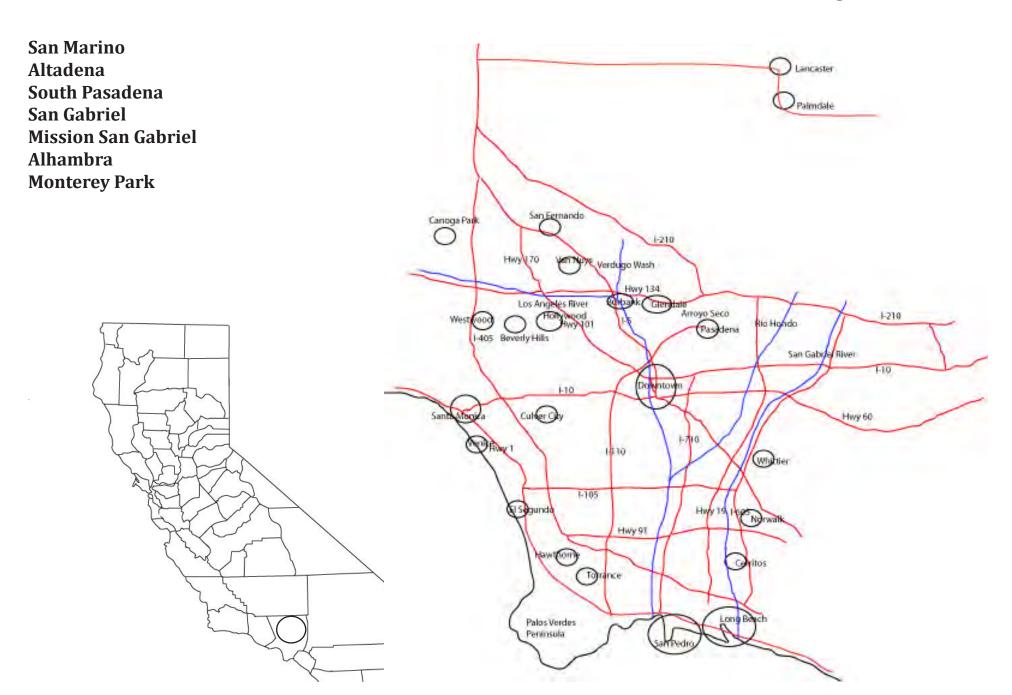
Los Angeles County

The Los Angeles Civic Center.
Part 3 of 25: San Gabriel Valley-San Marino,
Altadena, San Gabriel, Alhambra...



Los Angeles County

© 2012 by Larry Stevens stevens.lawrence@comcast.net




San Marino

San Marino is an upscale community where the power brokers of Los Angeles lived. The Chandlers, Huntingtons and Boswells lived here. (July 2004)























Altadena (July 2004)




Altadena



Altadena

Devil's Gate Dam at the top of Arroyo Seco. The Rose Bowl is in that canyon. (July 2004)



Pasadena




Pasadena




South Pasadena



























Alhambra

The city was incorporated in 1903. It now has a population of 83,000. (May 2004)



Alhambra (May 2004)



Alhambra (May 2004)



Monterey Park

This is rapidly becoming a Chinese City. 67% of the population is Asian and 47.7% is Chinese, the largest concentration of Chinese in the U.S. The total population is 60,269. (May 2004)

