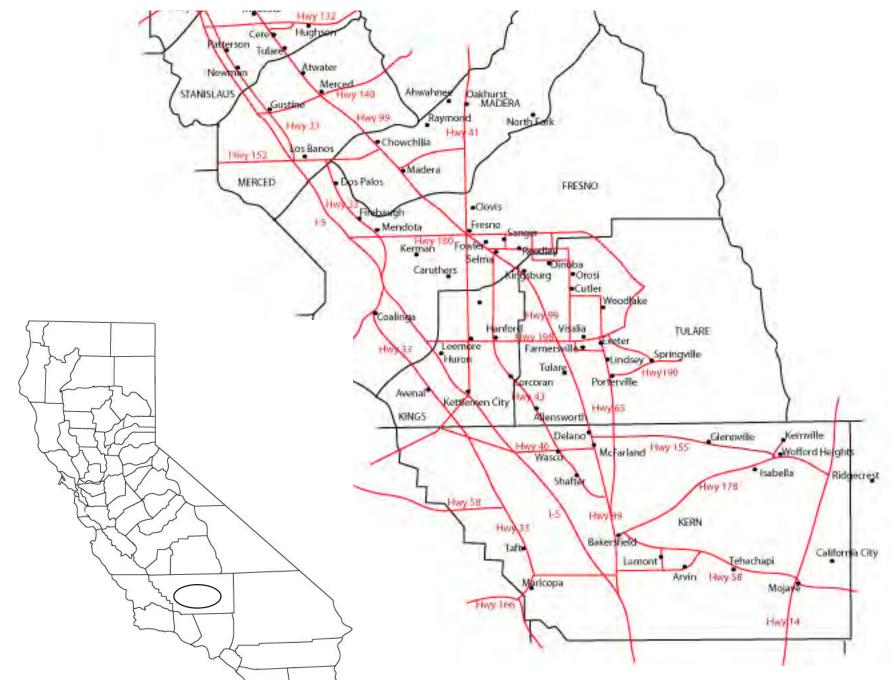
## **Kern County**


The Kern County Courthouse in Bakersfield. Part 4 of 6: Foothill communities.



#### **Kern County**


### © 2012 by Larry Stevens stevens.lawrence@comcast.net












#### Woody


Woody is a little bar stop along Highway 155. (May 2003)





(May 2003)





#### Glennville



#### Glennville



#### Glennville

(May 2003)



#### Kern River Valley

Kern River Valley as seen from the pass over the Sierra. (May 2003)




#### Kern River Canyon





#### **Kern River**





The original Kernville is now buried under Lake Isabella. The Army Corps of Engineers agreed to rebuild the town up river. The local residents chose a western motif for the new town. (May 2003)



10


# (May 2003)

- 1,000 B.C. \_\_ Tubatulabal and Kawaiisu Indian tribes occupy the Valley. Descendants still live in the area.
- Joseph Walker crossed the Southern Sierra. 1834 Walker pass later named for him. Kern River named after Edward Kern,
- 1846 Cartographer for explorer John C. Fremont. Gold discovered on Greenhorn Creek and the
- 1854 Kern River.
- Keysville established Site of the Mammoth 1856 and Keys Mines
- First Settlers on South Fork. Town of Weldon 1859 named.
- Whiskey Flat established to accommodate the miners of the Big Blue Mine. Name changed to Kernville in 1864. 1860
- Onyx store built by William Scodie. Gold also discovered on Kelso Creek and Piute Mountain. 1861
- The Civil War impacts the Southern Sierra. Massacre of 35 Indians occurred south of 1861-65
- 1863 Kernville.

- Kern County was formed. Havilah established as County Seat. 1866
- 1893 The town of Isabella established in honor of Queen Isabella.
- The Borel Hydroelectric Power Plant began producing electricity for the Red Car line 1904
- of Los Angeles. World famous "KR 1" Power Plant on the lower 1907 Kern River completed.
- Third power plant, "KR 3", near Riverkern completed. Provides power for parts of the 1921 Central Valley.
- 1926
- Kern Canyon Road opened. Isabella Dam Project started by the U.S. 1948 Corp of Engineers.
- The towns of Isabella and Kernville were 1951 moved to their present locations.
- 1953 Isabella Dam completed.
- Kern Valley Historical Society established. 1967

THIS MUSEUM IS STAFFED BY VOLUNTEERS OF THE KRV HISTORICAL SOCIETY COMPLETED IN 1997, IT IS FUNDED BY







(May 2003)





#### Lake Isabella



(May 2003)






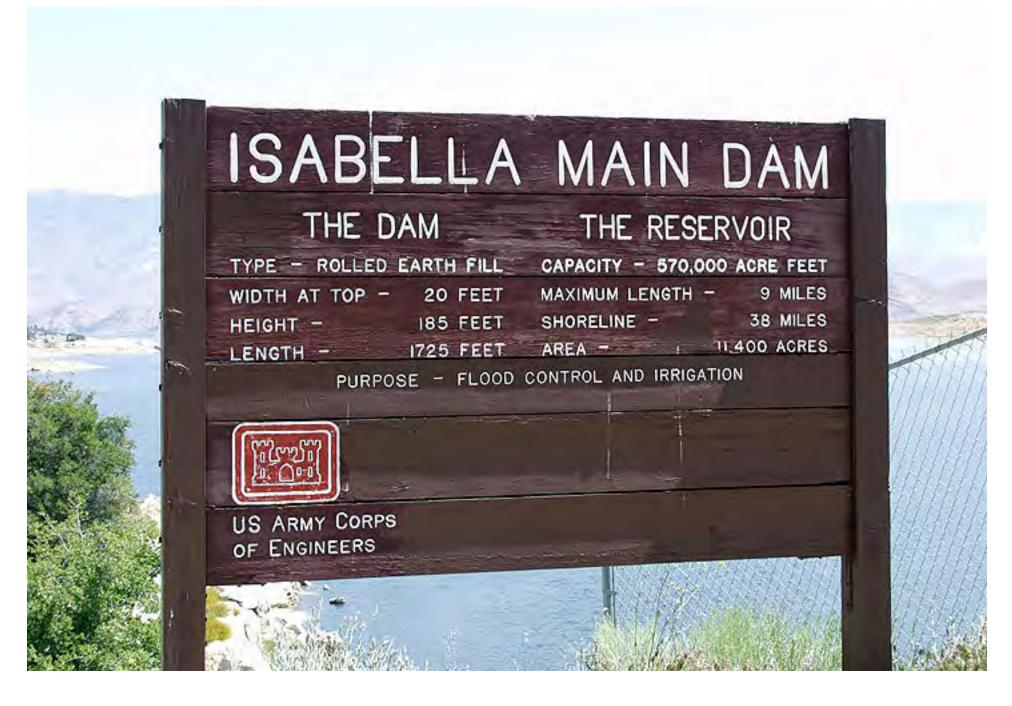
(May 2003)



#### Isabella Dam



#### Isabella Dam



#### Isabella

The original Isabella is buried in the reservoir. The town was moved to this location in 1953. (May 2003)



#### Isabella





#### Isabella



(May 2003)

#### **Wofford Heights**

Wofford Heights began in 1948 as a resort community. Its population is 2,000. (May 2003)



#### **Wofford Heights**



Bodfish is named for George Bodfish who settled here in 1867. Its population today is about 2,000. (February 2006)











#### Lake Isabella





# Bodfish

(February 2006)



### **Mountain Mesa**

The town was built on the edge of Lake Isabella. The population is 777. (February 2006)




### **Mountain Mesa**



# Highway 178

Lake Isabella. The Highway connects Bakersfield with Highway 395 in the Owens Valley. (February 2006)



### Weldon

Weldon is on Highway 178. It was founded in 1871 and has a population of 2,642. (February 2006)




# Weldon





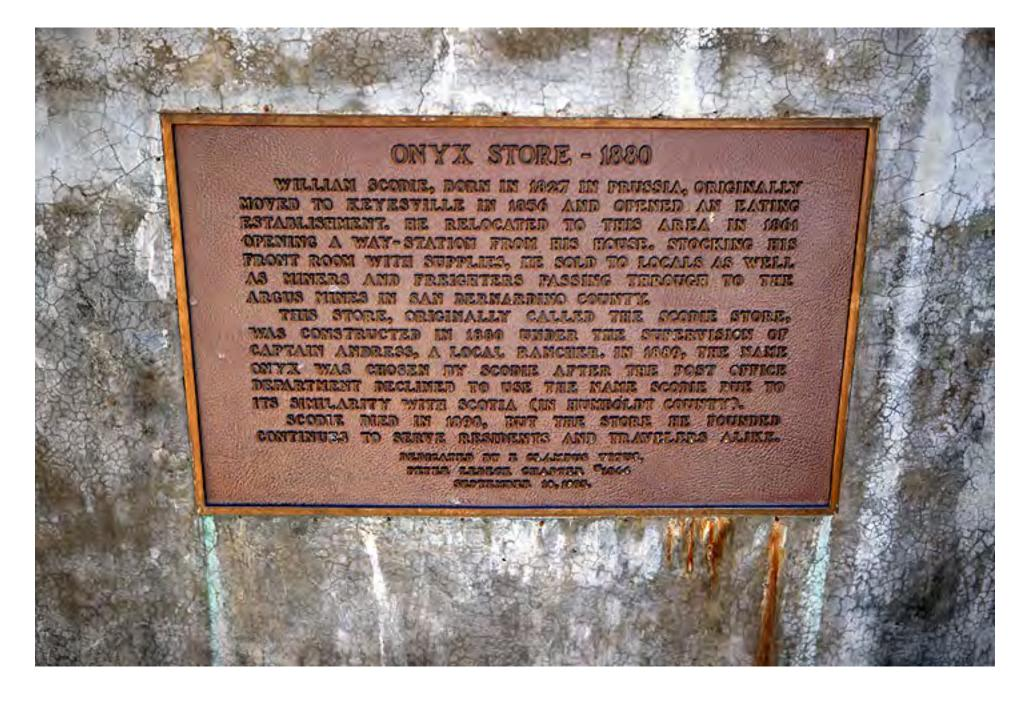
Onyx dates back to 1861. It now has a population of 475. It is on Highway 178. (February 2006)



(February 2006)



(February 2006)









(February 2006)

#### 

#### WALKER'S PASS

ONGLIGHED TO WINEFA E WALKER. AMERICAR TRAIL-BLAZER, WHO LEFT THE SAN JOAL IN VALLEY TRPOUGH THIS PASS IN 1434. THIS AREA WAS TRANFFISED BY TOTOGRAPHER EDWARD M KERN, AFTER WIGHTHER EDWARD M KERN, AFTER WIGH THE KERN BIVER, WAS NAMED, WHILE ACCOMPANYING THE FREMONT EXPEDITION OF 1145. AFTER 1860 IT BECAME A MINING FREIGHT ROUTE TO OWENS VALLEY.

#### DEDICATED APRIL 25 1937

MARKER PLACED BY

BAKERSFIELD PARLOR N9.42 N.S.G.W. EL TEJON PARLOR Nº 239 N.S.G.W. KERN COUNTY CHEMICE OF COMMERCE

VARANCE AND THE TARABASE AN INC.









