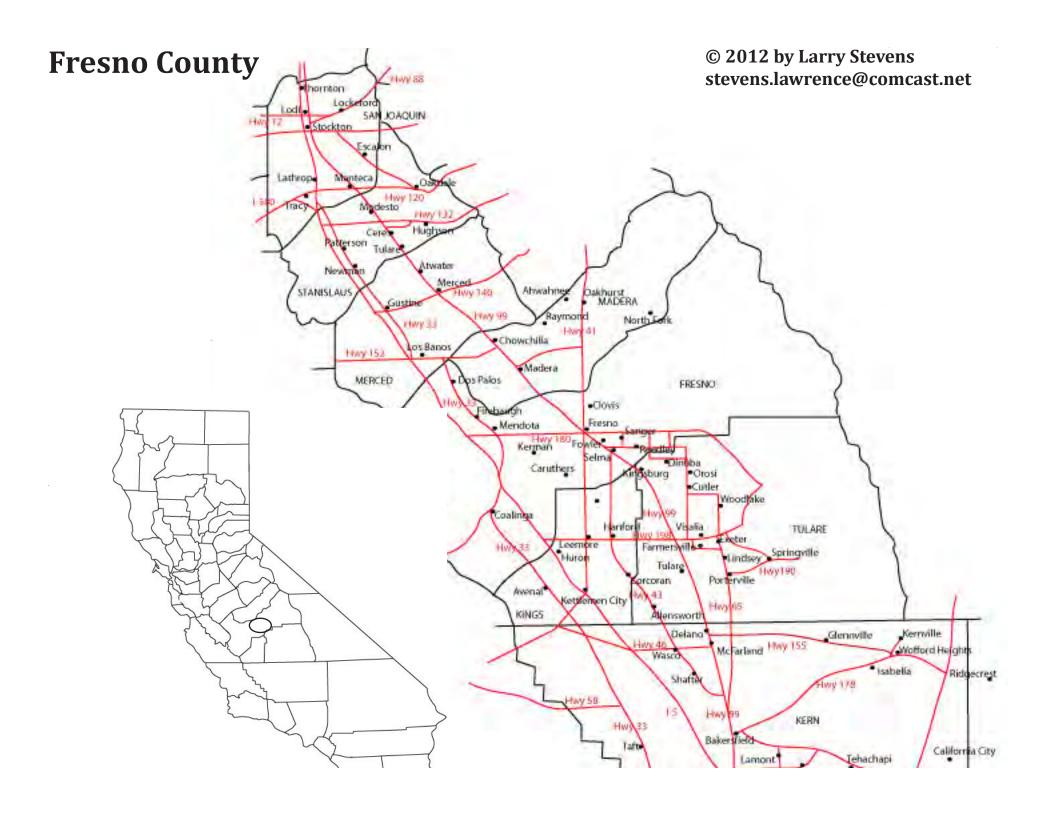
# Fresno County

The Fresno County Courthouse in Fresno.
Part 6 of 6: Tranquillity, San Joaquin City, Caruthers,
Five Points, Raisin City, Huron, Coalinga, Riverdale.






# **Tranquillity**


Tranquillity (this is how the town spells its name) has a population of 800. The post office dates back to 1910. (June 2002)



Tranquillity (June 2002)



Tranquillity (June 2002)



# **San Joaquin City**

The town has a population of only 400 but has been an incorporated city since 1920. (June 2002)



San Joaquin City (June 2002)



# **San Joaquin City**

This is a Sikh Temple. Guru Nanak is the founder of the Sikh religion which dates back to 1500. (June 2002)





# **San Joaquin City**







### Riverdale

Riverdale has a population of 3,150. The community dates back to 1875. (November 2009)














#### **Caruthers**

Caruthers has a population of 2,100. Its post office opened in 1891. (July 2003)















# **Raisin City**

Raisin City has a population, mostly Hispanic, of 380. The post office dates to 1907. (July 2003)



Raisin City (July 2003)



Raisin City (July 2003)




#### **Five Points**

Five Points' claim to fame is that more dollars in farm subsidy checks pass through this post office than any other post office. (June 2002)



Five Points (June 2002)



#### Helm

Helm is a huge Simplot chemical plant. Twenty percent of the pesticides used in the U.S. are used in California. California has only 2 to 3% of the cropland. (June 2002)



Helm (June 2002)



#### **Five Points**

A new paint job has spruced up the place since our last picture in 2002. (November 2009)



Five Points (November 2009)




# Manning Ave.

Manning cuts through the middle of the Westlands Water District, the largest in the U.S. Here 600 growers use federally supplied water to grow cotton. (November 2009)



Manning Ave. (November 2009)





#### Manning Ave.

A drought and a new environmental law to protect fish has limited the water available. Some farmers have discovered it is more profitable to sell their water allotment to Los Angeles. (November 2009)



### Manning Ave.

Some how these growers have convinced themselves that all Delta water belongs to them. That is not the case. (November 2009)



Manning Ave. (November 2009)



### Huron

The Huron City Hall. The population is 6,700. The community dates back to 1888. (May 2007)




















## Coalinga

Much of Coalinga was destroyed in the 1983 Earthquake. The new downtown is very pleasant. The population is 13,380. (June 2002)



## Coalinga

The city was incorporated n 1906. It is the home for two prisons, one of which is for violent sexual predators. (June 2002)




# Coalinga

The town sits in the middle of an oil field and is surrounded by a forest of derricks. (June 2002)



Coalinga (June 2002)



Coalinga (June 2002)



